

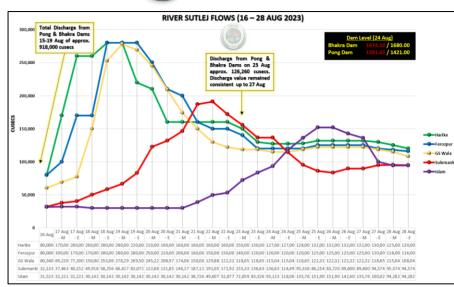
Flood River Sutlej - Evacuation Efforts

With issuance of timely early warning / advisory and pro-active engagement of all stakeholders by NDMA, coordinated evacuation of vulnerable / at-risk population from low-lying areas adjacent River Sutlej has been ensured in Districts Kasur, Okara, Bahawalnagar, Pakpattan, Vehari, Bahawalpur, Lodhran by Rescue 1122

Pers Evac / Tpt - 378,426
 Livestock Evac - 20,319

• Resources Deployed

Boats - 372
 Rescue Personnel - 1,408



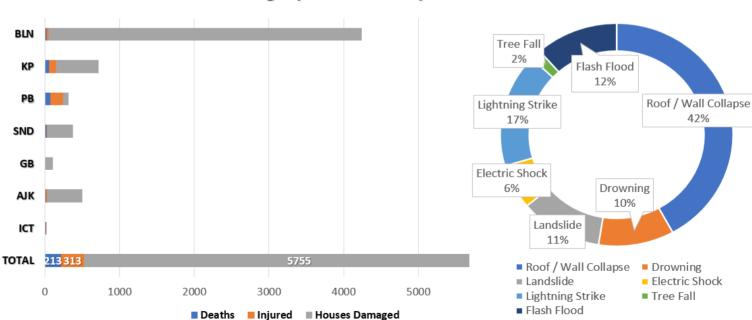
River Sutlej at **GS Wala, Sulemanki and Islam** are at **Medium Flood** Flows at all three points are on a **Decreasing Trend**

Cumulative Deaths Categorization

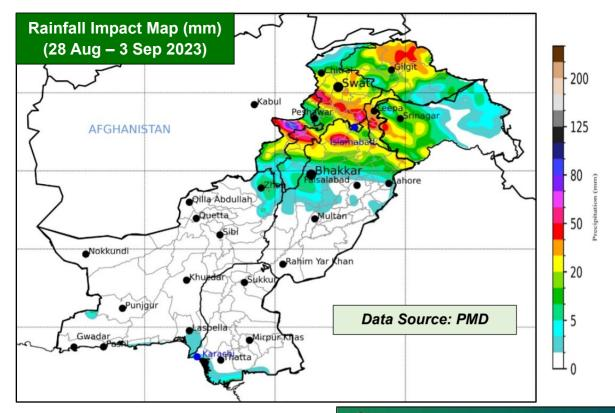
TOP RAINFALL RECORDED LAST 24 HOURS (MM)

- Balochistan. Barkhan 19
- Khyber Pakhtunkhwa. Kalam 3, Patan 18, Upper Dir 2, Malamjabba 1
- <u>Punjab</u>. Sialkot 25, Mangla 24, Lahore 22, Jhelum 17, Narowal 14, Gujrat 8, Murree 6, Rawalpindi 5, Gujranwala 2
- Sindh. Nil
- Gilgit-Baltistan. Nil
- State of AJ&K. Garhidupatta 05, Kotli 04
- <u>ICT</u>. Golra 11, Airport 10, Saidpur 8, Zero-point 7, Bokra 3

Cumulative Losses & Damages (25 June to Date)



Note: Losses / Damages data is provided by PDMAs / GBDMA / SDMA / Govt Depts and are preliminary.



RESERVOIR LEVELS (0600 hrs)							
Details		Tarbela	Mangla				
MCL (Feet)		1,550.0	1,242.0				
Dead Level (Feet)		1,402.0	1,050.0				
Water Level (Feet)		1550.00	1241.95				
Change Last 24hrs		+0.30	+0.15				
Live Storage (MAF)	Max	5.809	7.356				
	Present	5.809	7.352				
Change Last 24hrs		+0.017	+0.012				
% Dam Filled		100	99.95				
Change Last 24hrs		+0.30	+0.17				
Data Source: WAPDA (TDP & MDP)							

FFD Discharge Report Recorded at: 28-Aug-2023 18:00 PST							
River	Site	Inflow		Outflow			
Indus	Tarbela	159,000	>>	155,300	NORM		
	Kalabagh	200,161	5	192,161	NORM		
	Chashma	217,917	~	200,217	NORM		
	Taunsa	270,242	>>	246,742	NORM		
	Guddu	269,537	~	239,712	LOW		
	Sukkur	205,210	-	151,500	NORM		
	Kotri	153,711	53/	113,086	NORM		
Kabul	Nowshera	28,400	\	28,400	NORM		
Jhelum	Mangla	19,000	>>	17,515	NORM		
	Rasul	11,040	Mr.	7,990	NORM		
Chenab	Marala	45,541	/	22,218	NORM		
	Khanki	31,176	M	22,851	NORM		
	Q.Abad	19,935	W.	9,935	NORM		
	Trimmu	83,057	4	74,457	NORM		
	Panjnad	93,598	10h	76,948	NORM		
Ravi	Jassar	6,852	\rightarrow	6,852	NORM		
	Shahdara	24,104	\rightarrow	24,104	NORM		
	Balloki	35,495	>>	12,495	NORM		
	Sidhnai	27,289	>>	9,389	NORM		
Sutlej	GS Wala	108,049	\rightarrow	108,049	MEDIU		
	Sulemanki	108,386	\rightarrow	94,574	MEDIU		
	Islam	94,282	\rightarrow	94,282	MEDIU		

Forecasted Impact

- River Sutlej at GS Wala, Sulemanki and Islam are at Medium Flood Level and on Decreasing Trend
- At-risk Districts include Kasur, Okara, Bahawalnagar, Pakpattan, Vehari, Bahawalpur, & Lodhran
- Hot and Humid Weather with Chances of Rain-wind / Thundershowers
 - Khyber Pakhtunkhwa (Galiyat, Chitral, Dir, Swat, Mansehra, Kohistan, Abbottabad, Haripur, Mardan, Swabi, Nowshera, Kohat, Peshawar, Kurram, Bannu and Waziristan)
 - Punjab (Murree, Rawalpindi, Attock, Chakwal, Jhelum, Sialkot, Gujrat, Gujranwala, Narowal, Sargodha, Mianwali and Lahore)
- Rain-wind Thundershowers expected in Gilgit Baltistan and State of AJ&K
- Hot and Humid Weather expected in Balochistan and Sindh

Guidance Issued

- PDMAs to ensure early warning & prompt response in vulnerable areas in light of rain/wind-thundershowers (in areas indicated above).
- PDMAs to undertake regular public awareness on all media channels / social media to maximise general public's knowledge on risks associated with monsoon season; heavy rains, urban flooding, flash flooding, landslides, etc.
- Tarbela & Mangla Dam Authorities are advised to manage reservoirs levels, and use of spillways accordingly in coordination with stakeholders downstream
- City / District Administrations are to ensure contingency traffic plans for areas vulnerable to flooding in urban centres, (as indicated above) catering for prompt de-watering operations in flooded areas.
- PDMA Punjab to ensure timely early warning and evacuation of all at-risk populace living downstream of GS Wala, Sulemanki and Islam on River Sutlej.
- PDMA Punjab to ensure provision of medical care and relief items to displaced populace in camps
- PDMA Khyber Pakhtunkhwa, PDMA Punjab & SDMA to ensure early warning, prompt evacuation and response in vulnerable low-lying areas downstream Tarbela & Mangla Dams in-case of any emergent water discharges or flooding situation in light of present reservoir levels.
- GBDMA to ensure all necessary measures are undertaken to mitigate / prepare against GLOF incidents.
- NHA / FWO / Local C&W Depts to ensure pre-placement of machinery and timely restoration of damaged road linkages.
- Rescue Services, Armed Forces and leading NGOs / CSOs to ensure availability of personnel / equipment in the indicated areas & be on stand-by for rapid response.